



SUMMIT/TRC SOLUTIONS

Mary Richter
Recorded Electronically**944709**\$65.00
Page: 1 of 12
7/5/2022 9:36 AM
Burleigh County

Return Document to:
Summit Carbon Solutions, LLC
C/O Norfleet Land Services
3442 E Century Ave
PO Box. 2655
Bismarck, ND 58502

Tract No. ND-BU-0976.000, ND-BU-0977.000
ND-BU-0978.000, ND-BU-0979.000

EASEMENT AGREEMENT

This easement agreement ("Agreement") is made as of the date of the last Landowner signature to the Agreement (the "Effective Date") by and between **Mary R. Richter, a single person; and Marlyn J. Richter and Susan K. Richter, his wife, and Patrick J. Richter and Denise J. Richter, his wife, as tenants in common**, whose mailing address is set forth below, (hereinafter referred to as "Landowner", whether one or more), and **Summit Carbon Solutions, LLC**, an Iowa limited liability company, whose mailing address is 2321 N. Loop Drive, Suite 221, Ames, IA 50010, and its successors and assigns (such entity and its successors and assigns are collectively referred to as the "Company"). For the consideration of Ten and No/100 Dollars (\$10.00) and other good and valuable consideration, the receipt and sufficiency of which are hereby acknowledged, the parties agree as follows:

1. **Grant.** Landowner owns the real property described on Exhibit A, incorporated by reference herein, ("Landowner's Property") and hereby grants, sells and conveys unto Company, for use by Company and its agents, employees, designees, contractors, guests, invitees, successors and assigns, and all those acting by or on behalf of it, the following easements in, over, through, across, under, and along Landowner's Property in the approximate locations shown on Exhibit B, incorporated by reference herein, except as noted below:
 - a. **Pipeline Easement.** For a term of 99 years, a free and unobstructed permanent, non-exclusive pipeline easement fifty feet (50') in width ("Pipeline Easement"), for the purposes of owning, accessing, surveying, establishing, laying, constructing, reconstructing, installing, realigning, modifying, replacing, improving, substituting, operating, inspecting, maintaining, repairing, patrolling, protecting, changing slopes of cuts and fills to ensure proper lateral and subjacent support for and drainage for, changing the size of, relocating and changing the route or routes of, abandoning in place and removing at will, in whole or in part, one pipeline not to exceed twenty-four inches (24") in nominal diameter for the transportation of carbon dioxide and its naturally occurring constituents and associated substances and any appurtenant facilities above or below ground, including aerial markers, power drops, telecommunications, cathodic protection, and such other equipment as is used or useful for the foregoing purposes, (collectively, the "Pipeline Facilities").
 - b. **Temporary Easement.** For the period beginning on the Effective Date and terminating on the earlier of (i) the Company's delivery to Landowner of written notice of termination, which Company shall deliver within a reasonable time after completion of construction on the Landowner's Property or (ii) the expiration of 99 years, a free and unobstructed non-exclusive temporary construction easement (the "Temporary Construction Easement") for the purpose of accessing, surveying, establishing, laying, constructing, reconstructing, installing, realigning, modifying, replacing, improving,

W157



SUMMIT/TRC SOLUTIONS

murray-johnson
Recorded Electronically

944709

\$65.00

Page: 2 of 12
7/5/2022 9:36 AM
Burleigh County

substituting, operating, inspecting, maintaining, repairing, patrolling, protecting, changing slopes of cuts and fills to ensure proper lateral and subjacent support for and drainage for, changing the size of, relocating and changing the route or routes of, abandoning in place and removing at will, in whole or in part the Pipeline Facilities in the Pipeline Easement.

- c. Access Easement. For a term of 99 years, a free and unobstructed non-exclusive easement in, to, through, on, over, under, and across the Landowner's Property and over the property of Landowner adjacent to the Easements and lying between public or private roads and the Easements (the "Access Easement") for the purpose of ingress and egress to the Pipeline Easement and, while in effect, Temporary Construction Easement and for all purposes necessary and at all times convenient to exercise the rights granted to it by this Agreement. Access Easement may not be specifically shown on Exhibit B.

The Pipeline Easement, Temporary Construction Easement and Access Easement may be collectively referred to in this Agreement as the "Easements".

2. Location. Exhibit B shows the approximate location of the Pipeline Easement and Temporary Construction Easement and may show portions of the Access Easement. Company shall have the right to select the exact location of the Easements and the location of the pipeline and other Pipeline Facilities within the Pipeline Easement, such that the centerline of the pipeline may not, in all instances, lie in the middle of the Pipeline Easement. The parties acknowledge that Exhibit B may be in preliminary form, whether as sketches or surveys or otherwise. Accordingly, the parties agree that upon completion of a more complete depiction of the locations of the Easements, the Company, without joinder of Landowner, may replace Exhibit B with Exhibit B-1, which shall be such final, more complete exhibit, by affidavit, amendment or otherwise. However, upon the request of Company, Landowner agrees to cooperate with Company and to execute and deliver to Company any additional documents, including an amendment to this Agreement, for the purpose correcting the legal description or location of the Easements or making such other modifications requested by Company to accomplish the purposes of this Agreement. Company shall provide Landowner with a copy of the recorded affidavit, amendment or re-recorded Agreement.
3. Damages. The consideration paid by Company includes the value of the Easements and all damages, excluding livestock damages, within the Easements arising as a direct result of the initial construction of the Pipeline Facilities and subsequent restoration of Landowner's Property. Landowner (or, if leased, its tenant) has been compensated for all damages to growing crops within the Easements for the three (3) years following initial construction of the Pipeline Facilities and restoration of Landowner's property. Landowner releases and forever discharges Company from all such damages. Company agrees to pay Landowner a reasonable sum for any subsequent actual, proven damages to growing crops on Landowner's Property directly caused by the exercise of Company's rights under this Agreement.
4. Restoration. After it has exercised its rights to use the Easements in any manner that disturbs the surface of the Easements, Company will, insofar as reasonably practicable and except as the surface may be permanently modified in accordance with the rights granted under this Agreement, restore the ground disturbed by the Company's use of the Easements and will construct and maintain soil conservation devices on the Pipeline Easement as may be reasonably required to prevent damage to the property of Landowner from soil erosion

resulting from operations of Company under this Agreement. Company shall restore all fences to, as nearly as reasonably practicable to their condition prior to the use of said Easements, except for any portion within the Easements that is permanently altered in accordance with rights given under this Agreement.

5. Landowner's Use.

- a. Subject to the following subsections, Landowner may use the Easements for any and all purposes not inconsistent with the purposes set forth in this Agreement. Landowner's uses may include but shall not be limited to agricultural, open space, and installation and maintenance of fences (provided Company shall at all times have access through any such fence by means of a gate), provided that any such use is not otherwise prohibited by applicable law and provided that such use does not, in Company's sole discretion, cause a safety hazard or unreasonably interfere with Company's rights under this Agreement. The use of the Pipeline Easement by Landowner shall be regulated by Company requirements and all appropriate ordinances, regulations, resolutions or laws of the governmental entity with authority over the Pipeline Easement.
- b. Landowner may not use any part of the Easements in a way that may damage, destroy, injure, and/or interfere with the Company's right to use said Easements for the purposes set forth in this Agreement. Without limiting the generality of the previous statement, Landowner is not permitted to conduct any of the following activities on the Easements without the written permission of Company: (1) construct or permit the construction or installation of any temporary or permanent building or site improvements; (2) drill or operate any well or any equipment for the production or development of minerals; (3) remove soil or change the grade or slope; (4) impound surface water; or (5) plant trees or landscaping. Landowner further agrees that no above or below ground obstruction, whether temporary or permanent, man-made or natural, that, in the sole discretion of Company, may endanger or interfere with the efficiency, safety, or convenient operation of the pipeline and other Pipeline Facilities or use of the Easements may be placed, erected, installed or permitted to exist without the written permission of Company. In the event the terms of this paragraph are violated, or the Easements are otherwise obstructed in a manner that Company determines in its sole discretion interferes or may interfere with its rights hereunder, Landowner shall immediately remove such violation or obstruction upon receipt of written notice from Company or Company shall have the immediate right to correct or remove such violation or obstruction at the sole expense of Landowner. Landowner shall promptly reimburse Company for any actual expense related to such correction or removal. Landowner further agrees that it will not interfere in any manner with the purposes for which the easements under this Agreement are conveyed. Any improvements, whether above or below ground, temporary or permanent, installed by Landowner subsequent to the date that Company acquires the Easements, may be removed by Company without liability to Landowner for damages.
- c. Landowner acknowledges and agrees that during the initial construction of the Pipeline Facilities or any construction, maintenance, repair, replacement or removal work on the Pipeline Facilities, Landowner may not have use of the Easements for any purpose so as to avoid disrupting such construction or other work or compromising the safety considerations of the construction or repair work. Landowner agrees to abide by any and all safety instructions established by the Company.



SUMMIT/TRC SOLUTIONS

murray-johnson
Recorded Electronically

944709

\$65.00

Page: 4 of 12

7/5/2022 9:36 AM

Burleigh County

6. **Oil, Gas, and Other Minerals.** Landowner shall retain all the rights to oil, gas, and other minerals in, on and under the Easements; provided, however, as stated in 5(b), Landowner shall not be permitted to drill or operate equipment for the production or development of minerals on the Easements, but it will be permitted to extract the oil and other minerals from and under the Easements by directional drilling and other means, so long as such activities do not damage, destroy, injure, and/or interfere with the Company's use of the Easements for the purposes for which the Easements are being sought by Company.
7. **Indemnification.** Company agrees to indemnify and hold Landowner harmless from and against any claim or liability or loss from personal injury or property damage resulting from or arising out of the use of the Easements by Company, its servants, agents or invitees, excepting, however, such claims, liabilities or damages as may be due to or caused by the acts of Landowner, or its servants, agents or invitees.
8. **Assignment.** Company shall have the right to sell, assign, apportion, mortgage or lease this Agreement, as amended from time to time, and the Easements granted under it, in whole or in part, to one or more parties, and Company shall be released from its obligations under this Agreement to the extent of such sale, assignment, apportionment, or lease, provided that any such purchaser, assignee, apportionee, or lessee assumes Company's obligations. The Pipeline Easement and Access Easement shall be permanent, and the Easements and provisions of this Agreement, including all benefits and burdens, shall constitute a covenant and burden on the land and shall run with the land.
9. **Landowner's Interest.** Landowner, for itself, its heirs, successors, and assigns, represents, warrants, and covenants that it is the sole true and lawful owner(s) of Landowner's Property and has full right and power to grant and convey the Easements. Landowner hereby binds itself and its heirs, assigns, devisees, successors, and legal representatives to warrant and forever defend the above-described Easements and rights, unto Company, and Company's successors and assigns, against every person whomsoever lawfully claiming or to claim the same, or any part thereof. Landowner relinquishes, releases and waives all rights of dower, homestead and distributive shares in and to the Easements.
10. **Landowner Liens.** Landowner consents to Company contacting any lender, mortgagee, or other pre-existing holder of a lien or interest in the Property in order to secure a consent, subordination, non-disturbance agreement or such other document as Company deems necessary for the benefit of the parties. Such form may be recorded in the real estate records of the county in which Landowner's Property lies. Upon the request of Company, Landowner agrees to fully cooperate with Company in order to secure such document from each lender, mortgagee, or other pre-existing holder of a lien or interest in the Property. Landowner shall not be required to incur any third party out of pocket expenses in connection with assisting Company in the pursuit of the foregoing documents; all such third party out of pocket expenses relating to the same shall be paid by Company.
11. **Property of Company.** Notwithstanding any rule of law or equity, unless otherwise sold, bartered or conveyed to another party, the pipeline and all other Pipeline Facilities shall at all times remain the property of the Company notwithstanding that the pipeline or those facilities may be annexed or affixed to the freehold or abandoned in place by Company.



SUMMIT/TRC SOLUTIONS

murray stinson
Recorded Electronically**944709**\$65.00
Page: 5 of 12
7/5/2022 9:36 AM
Burleigh County**12. Miscellaneous.**

- a. To the extent provisions included in Exhibit C, incorporated by reference herein, if any, conflict with provisions of this Agreement, provisions of Exhibit C control.
- b. All notices given or permitted to be given under this Agreement shall be in writing. Notice is considered given either (i) when delivered in person to the recipient named above, (ii) upon deposit in the United States mail in a sealed envelope or container, postal charges prepaid, return receipt requested or certified mail, or (iii) upon deposit with an overnight courier service. Either party may, by notice given at any time, require subsequent notices to be given to another individual person, whether a party or an officer or representative, or to a different address, or both.
- c. This Agreement and the Easements granted under it shall be interpreted in accordance with the laws of the State of North Dakota and all applicable federal laws. All actions or proceedings with respect to this Agreement shall be instituted only in state or federal court of the states of Iowa or North Dakota, and Landowner consents to the jurisdiction of or venue in such courts.
- d. Company may exercise all or any of its rights in this Agreement at any time, and Company's non-use or limited use of any such rights shall not constitute forfeiture of or otherwise limit any such rights.
- e. The waiver or failure to enforce any provision of this Agreement by either Landowner or Company or the waiver of a breach or violation of any provision of this Agreement by either party shall not operate as or be construed as a waiver of any subsequent breach, or waiver or failure to enforce, of any provision of this Agreement.
- f. This Agreement may be signed in counterparts and all such counterparts shall be deemed as originals and binding upon each party executing any counterpart and upon its respective heirs, devisees, representatives, successors and assigns. Company's payment of consideration for this Agreement is evidence of Company's acceptance of the Agreement. This Agreement, or a memorandum giving notice of this Agreement, and exhibits, including subsequent Exhibit B-1, may be recorded in the real estate records of the county or counties where Landowner's Property lies.
- g. This Agreement, including all exhibits, addendums and amendments to the Agreement, and any payment or damage calculation sheets provided to the Landowner and any other documents signed contemporaneously with this Agreement, contain the entire agreement between the parties and there are not any other representations or statements, verbal or written that have been made modifying, adding to, or changing the terms of this Agreement. Except as provided in paragraph 2, this Agreement, shall not be abrogated, modified, rescinded, or amended in whole or in part without the written consent of Landowner and Company, in writing and executed by each of them.
- h. If any provision of this Agreement is invalid under any applicable statute or is declared invalid by a court of competent jurisdiction, then that provision shall be deemed to be severed from this Agreement and the remainder of this Agreement shall continue in full force and effect and shall be construed to the furthest extent legally possible so as to accomplish the purposes set forth in this Agreement.

Signature page(s) follows



SUMMIT/TRC SOLUTIONS

missy stinson
Recorded Electronically

944709

\$65.00
Page: 6 of 12
7/5/2022 9:36 AM
Burleigh County

Signature page to Easement Agreement

LANDOWNER:

Marlyn J. Richter

MARLYN J. RICHTER

14251 76th Avenue Southeast
Menoken, ND 58558

Date: 6-21-22

Susan Richter

SUSAN K. RICHTER


14251 76th Avenue Southeast
Menoken, ND 58558

Date: 6-21-22

ACKNOWLEDGMENT

State of NORTH DAKOTA)
County of Burleigh)ss

This record was acknowledged before me on the 21st day of June, 2022, by Marlyn J. Richter and Susan K. Richter, his wife, as tenants in common.



Benjamin Schreiber
Notary Public

My Commission Expires: 12-31-25



SUMMIT/TRC SOLUTIONS

Mindy Stinson
Recorded Electronically

944709

\$65.00
Page: 7 of 12
7/5/2022 9:36 AM
Burleigh County

Signature page to Easement Agreement

LANDOWNER:

Patrick J. Richter

PATRICK J. RICHTER

8200 145th Street Southeast
Menoken, ND 58558

Date: 6-21-22

Name: *Denise J. Richter*

Denise J. Richter

8200 145th Street Southeast
Menoken, ND 58558

Date: 6-21-22


ACKNOWLEDGMENT

State of NORTH DAKOTA)
County of Burleigh)ss
)

This record was acknowledged before me on the 21st day of June, 2022, by Patrick J. Richter and Denise J. Richter, his wife, as tenants in common.

Ben Schreiber
Notary Public

My Commission Expires: 12-31-25





SUMMIT/TRC SOLUTIONS

Mary R. Richter
Recorded Electronically

944709

\$65.00
Page: 8 of 12
7/5/2022 9:36 AM
Burleigh County

Signature page to Easement Agreement

LANDOWNER:

Mary R. Richter

MARY R. RICHTER


8090 145th Street Southeast
Menoken, ND 58558

Date: 6-30-22

ACKNOWLEDGMENT

State of NORTH DAKOTA)
)ss
County of BURLEIGH)

This record was acknowledged before me on the 30th day of June, 2022, by Mary R. Richter, a single person.



Benjamin Schreiber

Notary Public

My Commission Expires: 12-31-25



SUMMIT/TRC SOLUTIONS

Misty Johnson
Recorded Electronically

944709

\$65.00
Page: 9 of 12
7/5/2022 9:36 AM
Burleigh County

EXHIBIT A

Burleigh County, North Dakota
Township 137 North, Range 78 West
Section 7: Part of the NE

That part of the N1/2NW1/4 located North of the railroad right-of-way & All of the right-of-way and station ground property of the Soo Line Railroad Company (successor in interest to the Minneapolis, St. Paul & Sault St. Marie Railway Company) as the same is now located over and across the N1/2N1/2 thereof.

Burleigh County, North Dakota
Township 137 North, Range 78 West, 5th P.M.
Section 6: SE1/4, SW1/4, NW1/4
Township 138 North, Range 78 West, 5th P.M.
Section 31: SW1/4



SUMMIT/TRC SOLUTIONS

mrs. stinson
Recorded Electronically

944709

\$65.00

Page: 10 of 12
7/5/2022 9:36 AM
Burleigh County

Tract No. ND-BU-0976.000
ND-BU-0977.000
ND-BU-0978.000
ND-BU-0979.000

EXHIBIT C
ADDENDUM OF SPECIAL CONDITIONS

This Exhibit C is attached to and incorporated into that Easement Agreement between Landowner and Company (the "Easement Agreement"). Landowner and Company agree that to the extent the following provisions of this Exhibit conflict with the provisions of the Easement Agreement, the provisions of this Exhibit shall control.

1. **Pipeline Diameter.** Notwithstanding the diameter stated in Section 1(a) of the Easement Agreement, the pipeline constructed pursuant to the Easement Agreement shall not exceed twenty-four inches (24") in nominal diameter.
2. **Drain Tile & Terrace Repair.** For so long as Company exercises its rights under the Easement Agreement, if Landowner notifies Company that any drain tile, terrace or irrigation system on the Landowner's Property has been damaged as a direct result of the activities of Company, or those acting for or on behalf of it, in connection with the Easement Agreement, then Company shall (a) investigate the damages and (b) if Company confirms the claim, then Company shall repair or, if Company deems necessary, replace the damaged portion of such tile, terrace or irrigation system or, at Landowner's option, pay to Landowner the reasonable costs to so repair or replace the damaged portion of such system either at its original location or at such other location as will accomplish its original purpose. Landowner agrees to provide Company with satisfactory documentation of the costs of such repair or replacement.
3. **Easement Dimensions.** If the acreage of an Easement described on Exhibit B-1 is greater than the acreage of that Easement on Exhibit B, then Company shall true-up its payments to Landowner by paying to Landowner a sum for such additional acreage calculated using the same formulas used for the initial payment of consideration and satisfaction of damages to Landowner. Upon Company's tender of such payment, the releases and discharges given by Landowner in connection with such initial payment shall also apply to the areas described on Exhibit B-1.
4. **Release and termination of the Easements.** Company shall execute and record a release and termination of the Easements granted herein upon Company's abandonment (as determined by Company in Company's sole discretion) of the Pipeline Facilities.
5. **Abandonment.** If Company permanently ceases the use of and abandons the pipeline for a period of five (5) consecutive years, Landowner and Company shall comply with the abandonment requirements of 49 C.F.R. part 195
6. **Failure to Construct.** In the event Company has not commenced construction of the pipeline or other Pipeline Facilities within five (5) years after the Effective Date plus additional time referenced below (collectively, the "Commencement Period") then, upon the receipt of written request from Landowner, Company shall prepare a release of the Agreement and file it of record

Initials:

MJR
TJR
SR
MRR



SUMMIT/TRC SOLUTIONS

miray sfambon
Recorded Electronically

944709

\$65.00
Page: 11 of 12
7/5/2022 9:36 AM
Burleigh County

in the county in which the Landowner's Property resides. The Commencement Period shall be the period commencing on the Effective Date and continuing for five (5) years from the Effective Date plus any amount of time construction is delayed due to: (i) acts or orders of federal or state government; (ii) strikes; (iii) pandemics, (iv) a force majeure event, or (v) any other delay outside of Company's reasonable control.

7. **Easement Agreement Unchanged**. Except as specifically modified in this Exhibit, the terms of the Easement Agreement remain unchanged and in full force and effect.
8. **Capitalized Terms**. Capitalized terms not otherwise defined in this Exhibit shall have the same meaning as set forth in the Easement Agreement.

Initials: *MJR*
TRR *MR*
SR *MRE*



SUMMIT/TRC SOLUTIONS

Misty Johnson

Recorded Electronically

944709

\$65.00

Page: 12 of 12

7/5/2022 9:36 AM

Burleigh County

